🏆 reviewed paper

Climate Change and the Resilience of Megacities in South-East-Asia Creating Risk-Based Climate Change Information for Ho Chi Minh City's Settlements

Harry Storch, Nigel Downes, Kiduk Moon

(Dr. Harry Storch, Brandenburg University of Technology Cottbus, Department of Environmental Planning, Erich-Weinert-Straße 1, 03044 Cottbus, Germany, storch@tu-cottbus.de)

(Nigel Downes, M.Sc., Brandenburg University of Technology Cottbus, Department of Environmental Planning, Erich-Weinert-Straße 1, 03044 Cottbus, Germany, downes@tu-cottbus.de)

(Dipl.-Ing. Kiduk Moon, Brandenburg University of Technology Cottbus, Department of Environmental Planning, Erich-Weinert-Straße 1, 03044 Cottbus, Germany, moonkidu@tu-cottbus.de)

1 ABSTRACT

The emerging Southeast Asian Megacity of Ho Chi Minh City is experiencing a phase of rapid urbanisation and subsequent changes in city and regional land use patterns. Situated in an intra-tropical and low elevation coastal zone, the developing megacity is vulnerable to many of the adverse impacts of the present and future changes in climate. The paper summarises the impacts climate change will have on urban development in the mega-urban-region of Ho Chi Minh City. In consideration of climate change and urban development interrelations, the research case for adapting to climate change and the risks and opportunities of adaptation are set out. The methodological part of the paper provides generic guidance for using an Urban Structure Type approach to guide urban planning and the development responses to the impacts of climate change. It focuses on how to integrate the need to adapt to climate change into planning policy, the location of development, site layout and building design.

2 INTRODUCTION

Climate change represents one of the greatest challenges facing mega-urban regions in coastal areas of Southeast Asia. To meet this challenge the highly industrialised countries of Europe, North-America and Australia have to reduce their greenhouse gas emissions. Nevertheless all high-risk countries, such as Vietnam, have to recognise that some impacts of global climate change are unavoidable and as such there is an urgent need at present to start adapting these mega-urban-regions to the current impacts of extreme weather events and the predicted impacts of climate change to which they are likely to be confronted in the future. With more than half of Vietnam's population now living in low elevation coastal zones, defined as areas less than ten metres above sea level, coastal urban settlements are becoming increasingly vulnerable to the current and future impacts of climate change.

Climate change is likely to result in rising sea levels, more intense rainfall events and more frequent heat waves. The likely impacts of these on human settlements in emerging countries such as Vietnam include increased damage to housing and infrastructure, an increased energy demand, more vector-borne diseases, and increased stress on storm water management systems. The current urban development trends in Vietnam increase the vulnerability of settlements to climate change in large mega-urban regions. At the same time coastal settlements in the mega-urban regions of Vietnam are important in terms of population growth and investment and are playing a key economic and cultural role.

Most of Vietnam's settlements and infrastructure are concentrated in large mega-urban regions located at the two mega-deltas regions. Over the next decades a significant amount of new urban housing developments will be required in Vietnam, and particularly in the upcoming two megacities Ho Chi Minh City, located north of the southern Mekong river delta and Hanoi, which is located in the Red River delta in northern Vietnam. These new urban developments will shape the spatial pattern of the urban agglomerations for many decades. It is therefore of highest importance to plan in an integrated manner from the outset, how the spatial development direction in general and how buildings and infrastructure in these highly vulnerable regions in detail can be adapted to cope with the climate change related impacts they are likely to be effected over their lifetime.

Similar to other emerging mega-cities in Southeast Asia, Ho Chi Minh City (HCMC) is undergoing a rapid process of urbanisation accompanied by dramatically land use changes in the surrounding rural areas. An integrated Adaptation Planning Framework sets out the climate change adaptation issues that responsible administrative institutions, urban and regional planners and developers should consider and respond at different spatial levels of the urban development process, to ensure that the new urban development and

45

communities are constructed sustainably—so that they remain safe and liveable places for their future lifetime.

3 IMPACTS OF LOCAL AND GLOBAL CLIMATE CHANGE ON HO CHI MINH CITY

As a densely built-up urban area in a flat low lying region, Ho Chi Minh City (HCMC) is historically a region sensitive to climatic effects, mainly due to its location, 50 km from the South China Sea and northeast of the Mekong River Delta in an estuarine area of the Dong Nai River system with a high flow volume. The city is surrounded by marshes on the lower reaches of the embedded river system. The Saigon River, Dong Nai River, Nha Be River and Long Tau River flow through the city, and the rivers and canals form a complex network that is affected by the tide. The majority of the actual urbanised land is only 2 to 3 meters above the current sea level. This low elevation and heavy rainfall makes the city susceptible to flooding induced by tidal fluctuations. From October to January when high tide reaches its peak (1.5 meters), the water level in rivers and canals rise as high as, or more than that of the land elevation (Nguyen Huu Nhan 2006/Ho Long Phi, 2007). Each year, HCMC suffers many serious floods, not only in the rainy season from May though to November, where monthly average rainfall is 250 mm, but also during the season with high tide from September though to January (Duong Van Truc & Doan Canh, 2006). The number of flooded locations, their frequency and their duration has been seen to increase continuously (Ho Long Phi 2007). An additional cause for the serious problem of urban flooding is the process of ongoing rapid urbanisation, which has changed the land-use pattern of the metropolitan region. Natural streams, channels, lakes, wetlands and vegetation structures that can maintain the urban water balance have been replaced by impermeable surfaces causing increased surface run-off.

A regional climate change scenario (SEA START RC 2006) has showed that the lower Mekong River basin region will tends to get slightly warmer. Summer time in the region will be significantly longer in duration in the future. Hot days will increase by 2-3 weeks and the cool days will reduce also by 2-3 weeks. Rapid and dense urban expansion in HCMC has direct impact at the local scale by changing the urban climate. The additional impacts of future rises in temperature due to climate change, together with the observable increases in temperature due to urban heat-island (UHI) effects make Asian cities more vulnerable to higher temperatures (Kalnay & Cai 2003; Patz et al. 2005). The UHI-effect reveals the warming of the inner-core of HCMC that is significantly higher (up to 10°C higher) than typical temperatures in vegetated urban areas or the surrounding rural areas (Tran Thi Van 2004; Ho Tong Minh Dinh et al., 2006/ Le Van Trung et al., 2006). Due to its geographic location this flood-prone metropolitan area will always face natural hazards. However, vulnerabilities of lives and livelihood to climate-related environmental processes are primarily the result of inadequate and unsustainable urban planning practices, associated with complex natural settings and societal structures. This combination accumulates to a high average level of physical and social vulnerability in most parts of HCMC.

4 DOWNSCALING CLIMATE CHANGE IMPACTS ON URBAN SCALE

Ho Chi Minh City's (HCMC) settlements are integrated in an urban system that is affected by a number of internal and external pressures and therefore the impacts of climate change on the city, its settlements and infrastructure should be assessed in the context of this complexity. Vulnerability to climate change will vary considerably from settlement to settlement and even within settlements. The location, urban structure, dominant building type, socio-economic characteristics and institutional capacity are key factors that affect vulnerability and adaptive capacity of a settlement in the mega-urban region.

HCMC is characterised by urban structures of both planned and informal expansions of the urban morphology which are both degrading valuable natural areas in the hinterland, and are increasing the vulnerability of these areas to climate-related environmental changes or hazards. Additionally exposure to and sensitivity for climate change related risks and impacts are a result of physical processes, such as the building construction, urban planning, infrastructure provision or the transportation, creating these hazards, and the human processes, such as lifestyle choices, that lead to these vulnerabilities (Clark et al. 1998).

The main task in downscaling climate change assessments on urban level is that every region has its own urban development issues and possible adaptation options. In general, there is a methodological gap between the regional climate change model and urban development scenarios, which are limiting effective impact assessment (see figure 1). Knowing future temperature, precipitation and flooding trends without knowing







the general urban development path, limits the assessment of vulnerabilities of the future urban structures in relation to the future climate conditions in a regional context.

For regional climate change projections, extreme events are more important than average events and it will be difficult to predict simultaneously increases in magnitude and in frequency of events. For urban development scenarios a higher degree of flexibility is required but a rigorous approach is essential to produce spatially explicit and comparable results.

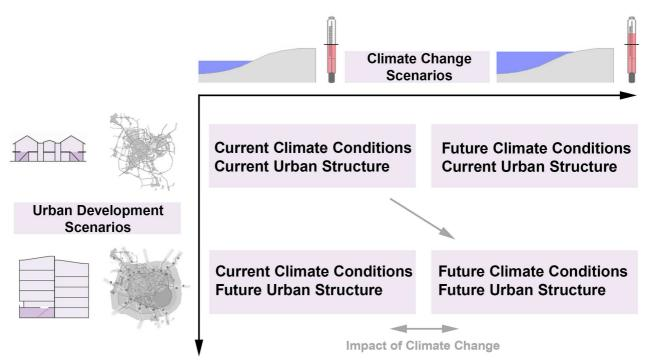


Fig. 1: Vulnerabilty Assessment of Climate Change Impacts for Mega-Urban-Regions

4.1 Spatial Adaptation Planning Framework

The urban environmental planning information system represents the central instrument to integrate the requirements and measures for adaptation to climate change supported by the urban structure type approach. A comprehensive analysis of results from previous project phases and additional existent planning tools, methods and processes will be the basis for the coordination and cooperation. The main function of the urban structure type approach is to spatially link an indicator concept which represents an interpretative method to integrate the biophysical aspect of the 'Exposure' to climate change related effects with the socio-economic aspect of assessing the 'Sensitivity' of people and places and environmental-related information. The urban structure type approach thus allows a multi-disciplinary identification of core indicators for spatially explicit 'vulnerability assessment' procedures.

The second main function of the urban structure type approach is the definition of a commonly accepted framework to structure HCMC into comparable types of spatial areas. This concept has been developed in cooperation with the partners of the field of urban planning as a practicable and appropriate method for the urban and environmental integration of our research in HCMC (Storch & Eckert 2007). The concept of neighbourhood can be seen in many ways by different scientific disciplines in an urban development context. Nevertheless, urban planning and especially planning information systems always have the need for the definition of an explicit physical reality (Wickop 1998). The concept of urban structure types is offering a multi-disciplinarily approach, which is essential in dealing with the inherent complexity of the urban environment in Asian Megacities. This common spatial framework based on urban structure and morphology, supports the necessary downscaling of climate change related impacts on urban areas and is in the case of vulnerability assessment procedures bridging the gap between the spatial scale and physical methods of urban environmental planning and the concerns of regionalised climate change research practices (Pauleit & Duhme 1998). The spatial classification and subdivision of HCMC's urban form according to urban typological principles, derived from urban environmental indicators, offers a coherent structure to

47

support cross-scale investigations across household, neighbourhood, district and urban-scale. In this respect, the developed urban structure type framework defines urban areas with homogenous characters, which integrate similar urban environmental conditions, and can provide a classification method of the morphological situation and the characteristics that can be expected in different areas. The urban structure type method integrates valuable urban indicators with regard to environmental, housing, and population aspects (Storch & Schmidt, 2006). Features of built-up areas, impervious surfaces, land use, housing types, and building density, population density and social status of urban areas can be related for every urban structural unit. Thus, the urban structure type framework contains a whole set of biophysical and socio-economic indicators (Banzhaf et al., 2007) to characterise the state and dynamics of the urban development in space and time as well as to foster planning strategies for adaptive urban development to climate change.







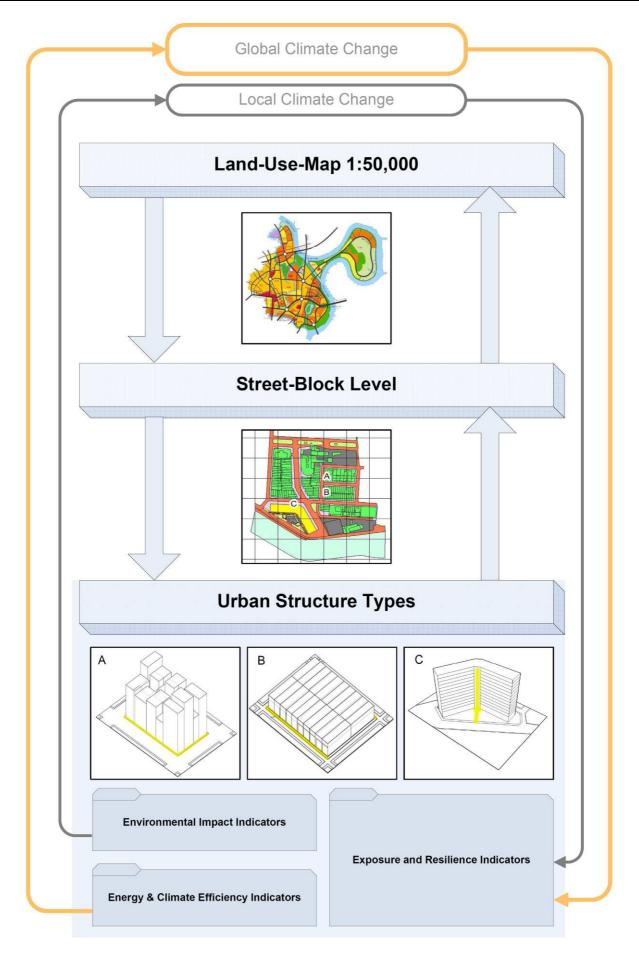


Fig. 2: Downscaling Climate Change Impacts On Urban Scale

49

4.2 Common Spatial Framework based on Urban Structure Types on Street-Block Level

Adaptation planning to Climate Change in an urban development context requires different strategies for different settlement types, because spatial planning concepts are very dependent on the particular local urban context. Different settlement types will have different implications for achieving the 'vulnerability' of different settlement and housing structures. Different discipline-specific methodological approaches to the 'urban environment' require a commonly accepted spatial working basis, which can ensure that the resulting heterogeneous investigations can be trans-disciplinarily integrated by using an adequate spatially explicit classification. The urban structure approach is providing a uniform methodological and spatial framework for the different tasks within the interdisciplinary network of the research project. Housing-related urban development decisions require a rational characterisation of urban structural landscapes according to structural indicators reflecting the degree of resilience and vulnerability of housing areas in HCMC. The typology approach ensures that data integration of different sources (remotely sensed, field-based, surveybased and map-based) with their original specific spatial/temporal resolutions and thematic contents can be operationally integrated in the GIS environment of the research project.

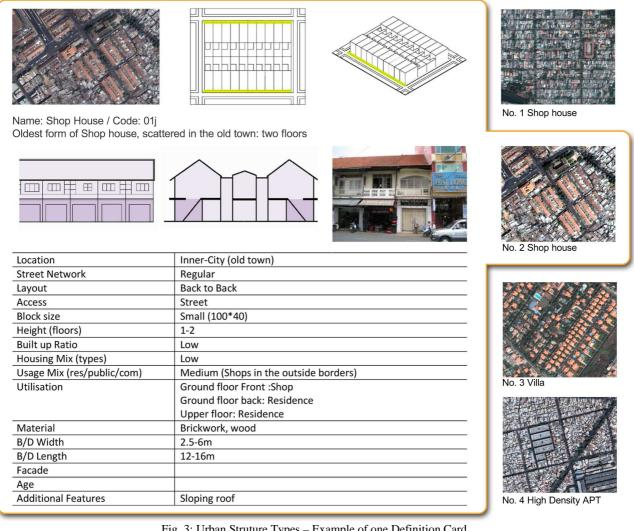


Fig. 3: Urban Struture Types - Example of one Definition Card

Settlement and housing types in HCMC are not uniform. Understanding these different types in HCMC therefore becomes crucial to the urban planning debate in the field of adaptation to climate change for this metropolitan region. It is therefore not the primary goal to develop a general definition of settlement and housing typologies in HCMC. Rather, an analysis of the resilience and sensitivity of urban typologies in a relatively representative model of different settlement and housing types is needed to assess the adaptive capacity of different urban settlement and housing structures. Urban typologies can provide a tool for the



50



structured and representative analysis of settlements in HCMC with its different components, of which the concept of 'Vulnerability' is in the context of adaptation planning to Climate Change an important one.

4.3 Definition of Urban Structure Types

Beginning with the basic housing archetypes in HCMC, each of these were conceptually divided into subtypes to generate urban structure types that are reflecting different biophysical exposure or impact indicators. Examples of the stepwise ordered selection rules are given in Figure 4.

| Planed Grid Structure ingre blocks with small inner road networks and inner ro | . Type name | Description | Location | Street Network | Layout | Access | Block size | Height Floors | Built up Ratio | Housing Mix (Types) | Usage Mix (Res/public/Com |
|---|--------------------------------------|---------------------------|----------------------------|-----------------|----------------|---------------------|--------------|---------------|----------------|------------------------|------------------------------|
| large books with small podestrain private podestrain private podes | Shop house Planned Grid Structure | | | regular | | | | | | | |
| Difb_Brop house pedetring pathways old Immediation Small </td <td rowspan="2"></td> <td>large blocks with small</td> <td></td> <td></td> <td></td> <td></td> <td></td> <td></td> <td></td> <td></td> <td></td> | | large blocks with small | | | | | | | | | |
| Sinal-size blocks, every house Sinal-size blocks, every house Image: size of the concell in the city apart in the cit | | | | | | | medium-large | | | | |
| Sinal-laced blocks, every house of ot some in mar-City regular regular Back to Back Street 12/3 / 12/3 medium form diagonal books, every medium 01: Shop house to a street inmar-City (regular) regular street 12/3 / 12/3 iow iow medium iow iow medium iow medium iow iow medium iow io | 01b Shop house | pedestrian pathways | old Inner-City | regular | Back to Back | Street / both sides | | 2-4 | hiah | low | high |
| Induce plot is connected Induce plot is | | Small-sized blocks, every | | | | | | | | | medium |
| Dic_Brop house to a strict Inner-City regular Back to Back Street 120*40 2-3 medium jow uses 011, Shop house the distruct from Shophouse scattered in 011, Shop house California from Shophouse scattered in 011, Shop house California from Shophouse scattered in 011, Shop house California from Shophouse scattered in 011, Shop house Freeduct 100*40 2-3 medium medium medium (Shoppout (Shoppout) 011, Shop house California from Shophouse scattered in 011, Shop house California from Shophouse scattered in 011, Shop house Freeduct (Shoppout) | | | | | | | small | | | | (basically resident |
| Oldest from of Shophouse.street in of UI, Shop house Other Parket (Shop house Other Parket (Shop and Shophouse) Other Parket (Shop and Shophouse) Other Parket (Shop and Shophouse) 011, Shop house Other Parket (Shop and Shophouse) Other Parket (Shop and Shophouse) Other Parket (Shop and Shophouse) Image: Shop house Other Parket (Shop and Shophouse) Image: Shop house Im | 01c Shop house | | Inner-City | regular | Back to Back | Street | | 2-3 | medium | low | |
| Shophouse Sottered in 01]_Shophouse Other City (old two) perplays regular street 12940 2 low low perplays 01_Shophouse Other City (old two) perplays regular street 10940 1-2 low low perplays 01_Shophouse perplays regular street 10940 1-2 low low perplays 01_Shophouse perplays regular street 10940 1-2 low low low 01_Shophouse perplays regular street 10940 1-2 low low low 01_Shophouse perplays regular regular street 10040 4-5 log low low 01_Shophouse house new area regular Street very large 2-3 medium medium perplays 01_Shophouse satements load di Inner-City irregular Street very large 2-3 medium medium medium 01_Shophouse satements load di Inner-City irregular street canal no blocks 1-2 low low low 01_Shophouse satements load di Inner-City i | | | initial only | regular | | | | | | | medium |
| Oil Shop house the of town 2 hoors old Inner-City (dd town) regular street 120/40 2 low town regular 011 Shop house Optimize Optimize Optimize Optimize Street Street Street Street Optimize Optimize Optimize Street S | | Shophouse scattered in | | | | | small | | | | (Shops on the blo |
| Orthogonal shophouse Dil_Shop house Outer Districts periphery periphery Outer Districts periphery regular street Image: Street 100'40 Image: Street 1 | 01j_Shop house | | old Inner-City (old town) | regular | | street | | 2 | low | low | periphery) |
| pate pate small mage small mage small mage mage 01_Shop house Redevelopment site with middle- to high-income grups, onetworks Redevelopment Area in Inter-City & grups, onetworks Redevelopment Area in Inter-City & grups, onetworks Redevelopment Area in Inter-City & grups, onetworks Image | | | | regular | | | | | | | medium |
| Of L_Shop house periphery regular street 100*40 1-2 low low use Activationment is low thit shophouse typology for middle to tiphy house Redevicionment mean inner-City Mean inner-City and the canals Redevicionment mean <td></td> <td></td> <td></td> <td></td> <td></td> <td>small</td> <td></td> <td></td> <td></td> <td>(basically resident</td> | | | | | | | small | | | | (basically resident |
| Redevicipment site with middle to high-income propus, careful and mainly new area Redevicipment Area in Inner-City & propus, careful and mainly new area Redevicipment regular small New plots street small 01e_Shop house houses in informal periphery (street- orientated) of an informal estiment area irregular New plots Street 100*40 4-5 high low low 01a_Shop house Shop house on the periphery (street- orientated) of an informal settlement area irregular Street very largo 2-3 medium medium border 01a_Shop house Carls of Non Along the canals irregular Street-canal Street & canal no blocks 1-2 low low low 01a_Shop house inear street orientated etiments along the constance orientated of an informal settlements along the canals irregular Street-canal no blocks 1-2 low-medium medium 01a_Shop house inear street orientated Outer Districts periph irregular street / side no blocks 1-2 low-medium medium 01a_Hotel house High-density tourist area with hotels, restaurants, services in dhoph seed iner-City, Dist. 1 regular Street small small small high low low 01h_Hotel house Web V | 01i_Shop house | | peripriery | regular | | street | | 1-2 | low | low | |
| shophouse typology for groups, orefve family aroups, orefve family bouses Redevelopment regular New pols Street Street 01e_Shop house houses new area regular street 10/40 4.5 high low low 101e_Shop house houses new area regular street 10/40 4.5 high low low 101a_Shop house houses new area regular Street very large 2.3 medium medium peiphery (treet- peiphery (treet- peiphery (treet- peiphery (treet- peiphery) imegular Street very large 2.3 medium medium medium peiphery (shop a 01a_Shop house canal one/two floors Along the canals street scanal no blocks 1.2 low low low 01a_Shop house linear street orientated orientated Street / side no blocks 1.2 low-medium medium medium 01g_Shop house linear street orientated Street / side no blocks 1.2 low-medium medium medium 01a_Shop house linear street orientated Street / side no blocks 1.2 low-medium medium 01a_Shop house linear str | | | | rogatai | | 011001 | 100 10 | | 1011 | 1011 | 400) |
| middle bigs Area in Inter-City & pouses regular New plots Street 100'40 4-5 high low low 11e Shop houses New plots Street 100'40 4-5 high low low 11e Shop houses on the periphery (street- orientated) of a informal estilement area oil a long the canal one-Nor fors Inter-City irregular Street very large 2-3 medium medium border 01a_Shop house estilement area oil inner-City irregular Street very large 2-3 medium medium border 01a_Shop house estilements along the elengated Spraw Along the canals irregular Street very large 2-3 medium medium medium border 01a_Shop house estilements along the elengated Spraw Along the canals irregular Street / side no blocks 1-2 low low low Shop based Clearly mixed inner-City_Dist_1 regular street / side no blocks 1-2 low-medium medium medium Shop base elengated Spraw Outer Districts peripher inner-City_Dist_1 regular street / side no blocks 1-2 low-medium | | | Redevelopment | | | | | | | | |
| One_Shop house groups, onetwor family houses New polos Street 100'40 4-5 high low low Informal Structure Shop houses on the periphery (treet- orientated) of an informal settlement area irregular irregular irregular irregular irregular 01a_Shop house Data informal settlement area old Iner-City irregular Street very large 2-3 medium medium border 01a_Shop house Data informal settlement area old Iner-City irregular Street very large 2-3 medium medium border 01a_Shop house Data informal settlement area old Iner-City irregular Street street or ion ion 01a_Shop house inear street orientated orientated irregular irregular irregular irregular irregular inear street ion iooks 1-2 iow iow iow 01d_Hotel house inhore.is services in indice is hiph-income prouse (Rowhouse) inner-City, Dist. 1 regular or datached Street 140'30m 2-8 very high medium imedium 01h_Town Rowhouse indice is hiph-income prouse (Rowhouse) indice is hiph-income er | | | | | | | | | | | |
| Dife_Shop house now area regular New plots Street 100'40 4-5 ngh low low Informal Structure sophouses irregular irregular Street 100'40 4-5 ngh low low Oila_Shop house Shop house Shop house offer and one five flows Oila_Shop house Innear street orientated of and flows Innear street street is a canal no blocks 1-2 low low low iow Shop house Innear street orientated Innear street street is a canal no blocks 1-2 low-medium medium medium Shop house Innear street orientated Innear street orientated Street / side no blocks 1-2 low-medium medium medium Shop bause Innear street orientated Innear street small orientated Street / side no blocks 1-2 low-medium medium commediu Oil _ Hotel house Innear street 140'30m 2-8 very high medium used Oil _ Hotel house Redevelopment a Redevelopment a Redev | | | | | | | emall | | | | |
| Informal Structure Shop busses on the periphery (Street- rinducted) of an informal settlement area irregular Street very largo 2.3 medium medium 01a_Shop house barse informal settlement area old Inner-City irregular Street & canal no blocks 1-2 low low low low 01a_Shop house canal centro floors Along the canals irregular Street & canal no blocks 1-2 low low low low 01g_Shop house ilenar street orientated elongated Sprawl Outer Districts periph irregular Street & canal no blocks 1-2 low-medium medium medium 01g_Shop house ilenar street orientated elongated Sprawl Outer Districts periph irregular irregular small no blocks 1-2 low-medium medium medium Shop base ilenar street orientated Street small small low-medium medium medium 01d_Hotel house inner-City_Dist_1 regular regular or datached Street 140*30n 2-8 very high medium medium 01d_Hotel house Redevelopment area Inner-City_Dist_1 regular or datached street 14 | 01a Shan hausa | | | requier | New plots | Street | | 4.5 | bigh | low | low |
| Shop house Street Very large 2-3 medium medium 01a_Shop house Bense informal settlement area old Inner-City irregular Street very large 2-3 medium medium border 01a_Shop house Dense informal settlements along the canal one-two floors Along the canals irregular Street-canal Street & canal no blocks 1-2 low low low 01g_Shop house linear street orientated elongated Sprawl Outer Districts periph irregular inear street orientated Street / side no blocks 1-2 low-medium medium medium medium medium medium Shop house elongated Sprawl Outer Districts periph irregular inear street orientated Street / side no blocks 1-2 low-medium medium medium Shop house ielensity tourist area with hotels, restaurants.services in nner-City, Dist.1 regular regular street small small elonythin imited resi (Shops 01d_Hotel house shophouses inner-City, B regular regular street small elonythin elonythin elonythin 01d_Hotel house Redevelopment a midule- to high-income< | o re_shop house | nouses | new area | regulai | New plots | Street | 100 40 | 4-0 | nign | 1000 | 10W |
| Shop house Street Very large 2-3 medium medium 01a_Shop house Bense informal settlement area old Inner-City irregular Street very large 2-3 medium medium border 01a_Shop house Dense informal settlements along the canal one-two floors Along the canals irregular Street-canal Street & canal no blocks 1-2 low low low 01g_Shop house linear street orientated elongated Sprawl Outer Districts periph irregular inear street orientated Street / side no blocks 1-2 low-medium medium medium medium medium medium Shop house elongated Sprawl Outer Districts periph irregular inear street orientated Street / side no blocks 1-2 low-medium medium medium Shop house ielensity tourist area with hotels, restaurants.services in nner-City, Dist.1 regular regular street small small elonythin imited resi (Shops 01d_Hotel house shophouses inner-City, B regular regular street small elonythin elonythin elonythin 01d_Hotel house Redevelopment a midule- to high-income< | Informal Structure | | | irrogular | | | | | | | |
| in a shop house settlement area old Inner-City irregular Street very large 2-3 medium medium periphery periphery periphery border 01a_Shop house Dense informal settlements along the settlements along the settlements along the settlement area along the settlement along th | informal Structure | Chan have an the | | inegulai | | | | | | | modium |
| orientated) orientated) of a interCity irregular Street very large 2-3 medium peripherey 01a_Shop house Dense informal settlement along the settlement along the elongated Sprawl Along the canals irregular Street canal no blocks 1-2 low low low low 01g_Shop house linear street orientated elongated Sprawl Outer Districts periph irregular Street / side no blocks 1-2 low low low Shop based clearly mixed irregular Street / side no blocks 1-2 low medium medium Shop based clearly mixed irregular regular street street no blocks 1-2 low low low 01d_Hotel house inner-City, Dist.1 regular regular or detached Street small small low low low 01d_Hotel house inner-City, Dist.1 regular or detached Street small small low low low low 01h_Town Rowhouse inner-City, B regular regular or detached street small low low low low 01h_Town Rowh | | | | | | | | | | | |
| Ola_Shop house settlement area old Inner-City irregular Street very large 2-3 medium medium border 01a2_Shop house Cansel informal estitements along the canal one/two floors Along the canals irregular Street & canal no blocks 1-2 low low low 01a2_Shop house elongated Sprawl Outer Districts periph irregular Street canal Street / side no blocks 1-2 low-medium medium me | | | | | | | | | | | |
| Dense informal settlements along the canal one/two floors Along the canals irregular Street-canal Street & canal no blocks 1-2 low low low 01g_Shop house linear street orientated elongated Sprawl Outer Districts periph irregular linear street orientated street / side no blocks 1-2 low low low Shop based Clearly mixed inear street orientated orientated Street / side no blocks 1-2 low-medium medium Shop based Clearly mixed regular inear street orientated street side no blocks 1-2 low-medium medium 01d_Hotel house inner-City, Dist.1 regular regular street small small immedium imedium immedium immed | ar ai i | | | | | | | | | | |
| Street <td rowspan="3">_ ·</td> <td></td> <td>old Inner-City</td> <td>irregular</td> <td></td> <td>Street</td> <td>very large</td> <td>2-3</td> <td>medium</td> <td>medium</td> <td>borders)</td> | _ · | | old Inner-City | irregular | | Street | very large | 2-3 | medium | medium | borders) |
| Ota2_Shop house canal one/two floors Along the canals irregular Street-canal Street & canal no blocks 1-2 low low low Olig_Shop house linear street orientated elongated Sprawl Outer Districts periph irregular linear street orientated no blocks 1-2 low low low low Shop based Clearly mixed regular regular regular street / side no blocks 1-2 low-medium medium medium Oil _ Hotel house High-density fourist area with hotels, restaurants_services in shophouses Inner-City, Dist.1 regular or detached Street small -2-8 very high medium medium Oil _ Hotel house shophouses Inner-City, Dist.1 regular or detached Street small -2-8 very high medium medium Oil _ Hotel house shophouses Inner-City, Dist.1 regular or detached Street small -2-8 very high medium week Oil _ Hotel house shophouse Inner-City, B Back to Back Street small -2-8 very high iow iow Oil _ Hotel house street small IoW+dow small | | | | | | | | | | | |
| Dig_Shop house linear street orientated elongated Sprawl Outer Districts periph regular linear street orientated Street / side no blocks 1-2 low-medium medium medium Shop based Clearly mixed regular regular regular regular high (basics commercity) Old_Hotel house High-density tourist area with hotels, restaurants, services in shophouses Inner-City, Dist. 1 regular regular small Old_Hotel house Redevelopment stewith areas Inner-City, Dist. 1 regular or detached Street 140'30m 2-8 very high medium use) Oth_Town Rowhouse Redevelopment a provious(Mohouse) Newly developed areas street 140'30m 4-5 high low low Oth_Town Rowhouse Newly developed areas regular or detached sides) 100'Las is development areas medium use) Oth_Town Rowhouse Newly developed areas regular one unit Streets 140'30 4-6 high low outside peri outside peri areas Oth_Shop Large unt (APT) areas regular one unit Streets 140'30 4-6 high iow | | | | | - · · | | | | | | |
| Ordg_Shop house elongated Sprawl Outer Districts periph irregular orientated Street / side no blocks 1-2 low-medium medium medium Shop based Clearly mixed regular regular regular regular no blocks 1-2 low-medium medium medium High-density tourist area with hotels, restaurants,services in abophouses Inner-City, Dist. 1 regular Back to Back small 2-6 very high medium usep (based Clearly mixed Old_Hotel house shophouses Inner-City, Dist. 1 regular or detached Street 140°30m 2-6 very high medium usep (based clearly mixed Old_Hotel house shophouses Inner-City, Dist. 1 regular or detached Street small small small small set Oth_Town Rowhouse groups (Rowhouse) areas regular or detached sides) 100°40m 4-5 high low low Oth_Town Rowhouse groups (Rowhouse) areas regular or detached sides) 100°40m 4-5 high low low Oth_Shop Large unit (APT) areas regular one unit Streets 140°30 4-6 <td rowspan="2">01a2_Shop house</td> <td>canal one/two floors</td> <td>Along the canals</td> <td>irregular</td> <td>Street-canal</td> <td>Street & canal</td> <td>no blocks</td> <td>1-2</td> <td>low</td> <td>low</td> <td>low</td> | 01a2_Shop house | canal one/two floors | Along the canals | irregular | Street-canal | Street & canal | no blocks | 1-2 | low | low | low |
| Ordg_Shop house elongated Sprawl Outer Districts periph irregular orientated Street / side no blocks 1-2 low-medium medium medium Shop based Clearly mixed regular regular regular regular no blocks 1-2 low-medium medium medium High-density tourist area with hotels, restaurants,services in abophouses Inner-City, Dist. 1 regular Back to Back small 2-6 very high medium usep (based Clearly mixed Old_Hotel house shophouses Inner-City, Dist. 1 regular or detached Street 140°30m 2-6 very high medium usep (based clearly mixed Old_Hotel house shophouses Inner-City, Dist. 1 regular or detached Street small small small small set Oth_Town Rowhouse groups (Rowhouse) areas regular or detached sides) 100°40m 4-5 high low low Oth_Town Rowhouse groups (Rowhouse) areas regular or detached sides) 100°40m 4-5 high low low Oth_Shop Large unit (APT) areas regular one unit Streets 140°30 4-6 <td>linear street orientated</td> <td></td> <td></td> <td>linear street</td> <td></td> <td></td> <td></td> <td></td> <td></td> <td></td> | | linear street orientated | | | linear street | | | | | | |
| Shop based Clearly mixed regular High-density fourist area with hotels, restaurants.services in 01d_Hotel house regular 01d_Hotel house Inner-City, Dist. 1 regular Back to Back small small (back commercial limited resi areas 01d_Hotel house Redevelopment site with shophouses Inner-City, Dist. 1 regular or detached Street small small use 01h_Town Rowhouse Redevelopment a middle- to high-income areas Newly developed areas Street small use small use 01h_Town Rowhouse New Development a settlement area Redevelopment city & areas Street small use use 01k_Shop Large unit (APT) areas regular or unit Streets 140'30 4-6 high Uik_Shop Large unit (APT) areas regular or unit Streets 140'30 4-6 high | 01g_Shop house | | Outor Dietricte porinh | irroqular | | Street / side | no blocke | 1-2 | low-medium | modium | modium |
| High-density tourist area with hotels. restaurants.services in shophouses Inner-City. Dist. 1 regular Back to Back small small small immed constraints. immed constraints.services in shophouses 01d Hotel house shophouses Inner-City. Dist. 1 regular or detached Street 140'30m 2-8 very high medium use) 01h Town Rowhouse Redevelopment site with shophouse typology for middle- to high-income middle- to high-income medium Newly developed areas Street regular Street (often from 2 small small -8 very high medium use) 01h Town Rowhouse Redevelopment areas Redevelopment regular or detached sides small 100'40m 4-5 high iow iow iow 01h Town Rowhouse Newly developed areas regular or detached sides small 100'40m 4-6 high iow iow 01k_Shop Large unit (APT) areas regular one unit Streets 140'30 4-6 high iow iow 1k_Shop Large unit (APT) areas regular one unit Streets 140'30 4-6 high iow | | elongated oprawi | Outer Districts peripri | inegulai | onentated | 0110017 3100 | TIO DIOCKS | 1-2 | iow-meanam | moulan | mearam |
| High-density tourist area with hotels. restaurants.services in shophouses Inner-City. Dist. 1 regular Back to Back small small small immed constraints. immed constraints.services in shophouses 01d Hotel house shophouses Inner-City. Dist. 1 regular or detached Street 140'30m 2-8 very high medium use) 01h Town Rowhouse Redevelopment site with shophouse typology for middle- to high-income middle- to high-income medium Newly developed areas Street regular Street (often from 2 small small -8 very high medium use) 01h Town Rowhouse Redevelopment areas Redevelopment regular or detached sides small 100'40m 4-5 high iow iow iow 01h Town Rowhouse Newly developed areas regular or detached sides small 100'40m 4-6 high iow iow 01k_Shop Large unit (APT) areas regular one unit Streets 140'30 4-6 high iow iow 1k_Shop Large unit (APT) areas regular one unit Streets 140'30 4-6 high iow | Shan based Clearly mixed | | | regular | | | | | | | |
| High-density tourist area with hotols, restaurants,services in shophouse Inner-City, Dist. 1 regular Back to Back or detached small small 2-8 very high medium use) 01d_Hotel house shophouses Inner-City, Dist. 1 regular or detached Street 140'30m 2-8 very high medium use) 01d_Hotel house shophouse typology for middle- to high-income areas Back to Back Street 140'30m 2-8 very high medium use) 01h_Town Rowhouse groups (Rowhouse) regular or detached sides) 100'40m 4-5 high low low 01k_Shop Large unit (APT) Area in Inner-City & areas regular one unit Streets 140'30 4-6 high low outside per outside per outside per 01k_Shop Large unit (APT) areas regular one unit Streets 140'30 4-6 high low | Shop based Clearly mixed | | | regulai | | | _ | | | | high |
| with hotels, restauratis services in staturatis services in the ophouses Inner-City, Dist. 1 Back to Back or detached small Street 140'30m 2-8 very high medium use) 01d_Hotel house Redevelopment site with shophouses typology for middle- to high-income prouge (Kryotouse) Newly developed areas Street regular Street (often from 2 small small -8 Very high medium use) 01h_Town Rowhouse prouge (Kryotouse) Redevelopment areas regular or detached sides) small -8 | | Link depaits to whet one | | | | | | | | | |
| Inter-City Back to Back or detached small wery high imited residentiated residentresidentiated residentiated reside | | | | | | | | | | | |
| Old_Hotel house shophouses Inner-City, Dist. 1 regular or detached Street 140*30m 2-8 very high medium use) 01d_Hotel house Redevelopment site with shophouse typology for middle- to high-income groups (Rowitouse) Newly developed areas Street regular Street (often from 2 small - | | | | | Deals to Deals | | | | | | |
| Redevelopment site with shophouse typology for middle- to high-income groups (Rowhouse) Newly developed areas Street regular Street Back to Back or detached Street sides) Iow Iow 01h_Town Rowhouse groups (Rowhouse) Redevelopment areas Redevelopment regular Redevelopment or detached Street sides) 100'40m 4-5 high Iow Iow 01h_Town Rowhouse groups (Rowhouse) Redevelopment settlement area Redevelopment Newly developed regular regular small 100'40m 4-5 high Iow Iow 01k_Shop Large unit (APT) areas regular one unit Streets 140'30 4-6 high Iow border Legend irregular regular | 0411 11-11-11-11-11-1 | | In the Dist of | and see the set | | 0 | | ~ ~ | | | |
| shophouse typology for middle- to high- income groups (Routhouse) Newly developed areas Redevelopment Area in Inmer-City & Newly developed settlement area Redevelopment Area in Inmer-City & Newly developed areas Streets small 100'40m 4-5 high Iow Iow 01k_Shop Large unit (APT) Newly developed settlement area Redevelopment Area in Inmer-City & Newly developed areas one unit Streets 100'40m 4-6 high Iow medius outside per outside per available 01k_Shop Large unit (APT) Legend irregular one unit Streets 140'30 4-6 high iow border | UId_Hotel house | | Inner-City, Dist. 1 | regular | or detached | Street | 140 SUM | 2-8 | very nign | meaium | use) |
| middle- to high-income groups (Rowhouse) areas Back to Back (often from 2 regular small Dh_Town Rowhouse New Development a previously (informal settlement area Redevelopment Area in Inne-City & Newly developed regular or detached sides) 100*40m 4-5 high iow iow Dik_Shop Large unit (APT) areas regular one unit Streets 140° 4-6 high iow outside per outside per outside per Legend irregular regular one unit Streets 140° 4-6 high iow border | | | Marcal and a second second | | | 0 | | | | | |
| Oth_Town Rowhouse groups (Rowhouse) regular or detached sides) 100*40m 4-5 high low low New Devolopment a previously informal settlement area Area in Inner-City & settlement area mediud small small small (Shopson outside per outside per outside per one unit Streets 140*30 4-6 high low outside per outside per one unit 01k_Shop Large unit (APT) areas regular one unit Streets 140*30 4-6 high low border | | | | | Dealers Deale | | | | | | |
| New Development a previously informal settlement area Redevelopment Area in Inner-City & settlement area mediu Newly developed areas mediu regular mediu small Otk_Shop Large unit (APT) areas regular one unit Streets 140°30 4-6 high low border Legend irregular regular medium #4-6 high rich high | | | areas | | | | | | | | |
| proviously informal settlement area Area in Inner-City & Newly developed areas small regular small 140°30 4-6 high low border 01k_Shop Large unit (APT) Legend irregular one unit Streets 140°30 4-6 high low border | 01h_Town Rowhouse | | | regular | or detached | sides) | 100*40m | 4-5 | high | low | |
| settlement area Newly developed areas small small small outside per border D1k_Shop Large unit (APT) 140°30 4-6 high Iow border Legend irregular regular regular regular regular regular regular regular medium 4-7 Floors very high very high very high | | | | | | | | | | | |
| Otk_Shop Large unit (APT) areas regular one unit Streets 140*30 4-6 high low border Legend irregular | | | | | | | | | | | (Shopson the |
| Legend irregular very large >20 Floors very high very high Irregular large 8 Floors high rich high regular medium medium medium medium medium | | settlement area | | | | | | | | | outside periphere |
| Legend irregular large 8 Floors high rich high redium medium d-7 Floors medium | 01k_Shop Large unit (APT) | | areas | regular | one unit | Streets | 140*30 | 4-6 | high | low | borders) |
| Legend irregular large 8 Floors high rich high redium medium d-7 Floors medium | | | | | | | voor lorgo | >20 51000 | yony high | | voor high |
| regular medium 4-7 Floors medium medium mediu | | | I brene I | irregular | | | | | | rich | |
| | | | Legend | | - | | | | | | |
| | | | l | regulai | | | email | 1-3 Eloore | low | low | Inedium |

Fig. 4: Urban Structure Types - Example of Indicator-based Definition Rules

The most complicated structure in HCMC is represented by the shophouse structure, which was divided into more specific subtypes to reflect the broad variety of these predominant settlement structures occurring often in the inner-districts of HCMC. Examples of the physical building-specific indicators which were used to define the final housing typologies are given in Figure 3.

Each example study site represents one housing typology found within the settlement pattern of HCMC. First, these study sites were spatially defined through examination of high-resolution satellite images and later verified by ground recognition of pre-selected archetypes. Example sites were selected following two primary criteria: archetypical representation of the urban structure type and correlation to pre-existing statistical and spatial data sources. Each structure type is selected to represent one housing typology found within the neighbourhood pattern on the district level. The physical boundaries of the housing typologies are defined by street blocks. The study site is embedded within the surrounding urban fabric of the neighbourhood pattern. Data collected from the study sites for the representing housing typology will be used to formulate scores for physical resilience and exposure of the building structure based on descriptive indicators. The neighbourhood pattern is represented as a puzzle, in which the separate urban structural units fit together to form the complete picture of settlement developments in HCMC.

Clearly, the structure and arrangement of housing areas are factors influencing exposure and resilience to impacts of climate change in an urban spatial context. Recognition of this connection makes it possible to reevaluate the housing development pattern as one fundamental determinant in the formation of urban vulnerability to climate change, because, if replicated on multiple sites, the housing development pattern becomes an integral part of the urban fabric of HCMC. The exposure and resilience pattern of each housing development helps to determine the ultimate vulnerability for climate change risks of the urban region. In the

51

times of climate change urban resilience and exposure are strongly influenced by the choices that are made about which housing types to build (Storch & Schmidt 2008).

5 SUMMARY AND OUTLOOK

Future urban development scenarios for the mega-urban-region of HCMC are closely interrelated with climate change adaptation. The consequences of climate change will be influenced by the economic, social and technological conditions, which will for HCMC be very different from those of today. These conditions will have an effect on the vulnerability of HCMC's future settlement structure to climate change impacts, by influencing the future 'adaptive capacity' – the ability of the biophysical urban structure to adapt to climate change impacts by increasing their resilience to climate change effects.

The small-scale spatial variability and heterogeneity of the urban landscapes of HCMC define a spatial pattern of vulnerability and risk. The basic concept of urban structure types is therefore the integrating approach for the assessment of vulnerability of the urban area of HCMC. Defined by the street network, the building-layers are presented as central information basis using the urban structure type approach. A further indicator-based classification of these structures enables the correlation of resilience with urban structures.

The most important adaptation strategy will be based on two options. First, the prevention of effects through combined structural and technological measures (e.g. construction of resilient buildings and housing structures, increase in the water storage capacity of new urban developments) and second, prevention of effects through legislative, regulatory and policy measures (e.g. planning policies that take account of climate change; amending design standards for more resilient building structures and (re)location of housing away from high risk areas.

As an initial result, the following recommendations can be formulated for decision making on regional and urban levels in the metropolitan region of HCMC:

1. the progressive biophysical effects and impacts of climate change need to be consequently mitigated at the urban regional scale;

2. spatially explicit vulnerability assessment procedures should contribute to an improved coordination of regional planning scenarios and target setting for adaptation of land use to climate change and mitigation of greenhouse gas emissions;

3. urban land uses of importance for adaptation to climate change should be more strongly weighted in urban development and land use planning;

4. urban structure types with potential for mitigation of carbon should be more strongly realised in scenarios for urban redevelopment;

5. institutional responsibilities at urban planning and regional activity levels for analysis and supply of information and data on spatial effects of climate change, exposure, sensitivities and vulnerabilities of the urban environmental structural components and the formulation of adaptation strategies should be precisely clarified and coordinated more efficiently;

6. cross-sectoral cooperation between land use planning and sector planning at the urban scale should be further improved for the development of common strategies for adaptation of Ho Chi Minh City to climate change.

Urban environmental planning needs to clarify its responsibilities for contributing to long-term achievements of regional adaptation objectives. Its procedural elements, which are directly linked to the vulnerability assessment process based on spatial information of the planning information system, should be strengthened and its objectives and area designations should be well integrated into regional and urban planning. Spatial planning bodies of the mega-urban region should take over increasing responsibility to voluntarily coordinate their activities with other sector planning authorities, in order to set common targets for adaptation of the region's area management to climate change.

6 ACKNOWLEGEMENT

The research project 'Integrative Urban and Environmental Planning for Adaptation Ho Chi Minh City to Climate Change - Sustainable Strategies for Climate-Oriented Urban Structures, Energy-Efficient Housing Typologies and Comprehensive Environmental Protection for Megacities of Tomorrow' is financed as part





52

of the new research programme 'Sustainable Development of the Megacities of Tomorrow' by the German Federal Ministry of Education and Research (BMBF). Following an evaluation of the preoperational phase of the project 'Sustainable Housing Policies for Megacities of Tomorrow - the Balance of Urban Growth and Redevelopment in Ho Chi Minh City' (2005-2008), the main phase of the BMBF-research programme, now focuses on "energy- and climate-efficient structures in urban growth centres", initiated mid 2008 and will run up to 2013 (www.emerging-megacities.org). Coordinated by the lead partner Brandenburg University of Technology Cottbus, a multi-disciplinary German, European and Vietnamese team, aims to develop an integrated "Adaptation Planning Framework for Climate Change in the Urban Environment of Ho Chi Minh City" (www.megacity-hcmc.org).

7 REFERENCES

- BANZHAF, E.; HANNEMANN, K.; MARTINI, M.; GRESCHO, V. and NETZBAND, M. (2007) Monitoring the urban development with integrated system from RS observation and GIS information. In: Urban Remote Sensing Joint Event, 2007, Paris, pp. 1-7.
- CLARK, G.E., MOSER, S.C., RATICK, S.J., DOW, K., MEYER, W.B., EMANI, S. JIN, W., KASPERSON, J.X., KASPERSON, R.E. and SCHWARZ, H.E. (1998) Assessing the vulnerability of coastal communities to extreme storms: the case of Revere, MA., USA. Mitigation and Adaptation Strategies for Global Change 3: pp. 59-82.
- CUTTER, S.L., BRYAN J. BORUFF, B. J. and SHIRLEY, W.L. (2003) Social Vulnerability to Environmental Hazards, Social Science Quarterly 84 (1), pp. 242-261.
- CUTTER, S. L. (1996) Vulnerability to environmental hazards. Progress in Human Geography. 20,4, pp. 529-539.
- DEILMANN, C. (2007). High-Resolution Damage Simulation Flood Damage to Residential Properties. In J. Schanze (Ed.), Flood Risk Management Research. From Extreme Events to Citizens Involvement. Proceedings European Symposium on Flood Risk Management Research (EFRM 2007), 6th-7th February 2007 (pp. 90-96). Dresden, Germany: Dresden : IÖR.
- DUONG VAN TRUC and DOAN CANH (2006) Gradual application of sustainable urban-drainage system to reduce vulnerabilities to flood by overflow-rain and protect environment and resources in Ho Chi Minh City, Internal Report, Institute of Tropical Biology (ITB) Ho Chi Minh City, Vietnam.
- FÜSSEL, H. M. (2007) Vulnerability: a generally applicable conceptual framework for climate change research. Glob Environ Change 17, pp. 155–167
- HAGGAG M.A. and AYAD H.M. (2002) The urban structural units method: a basis for evaluating environmental prospects for sustainable development, Urban Design International, Volume 7 (12), Number 2, June 2002, pp. 97-108.
- HO LONG PHI (2007) Climate change and urban flooding in Ho Chi Minh City, Proceedings of the Third International Conference on Climate and Water 3-6 September 2007, Helsinki, Finland, pp. 194-199.
- HO TONG MINH DINH, LE VAN TRUNG and TRAN THI VAN (2006) Surface Emissivity in determining Land Surface Temperature. E-Proceedings of the International Symposium on Geoinformatics for Spatial Infrastructure Development in Earth and Allied Sciences 2006.
- IPCC (Intergovernmental Panel on Climate Change) (2001) Climate Change 2001: Impacts, Adaptation and Vulnerability, McCarthy, J.J., Canziani, O.F., Leary, N.A., Dokken, D.J. and White, K.S. (eds.), Cambridge: Cambridge University Press.
- KALNAY, E. and CAI, M. (2003) Impact of urbanization and land-use change on climate. Nature, 423, pp. 528-531.
- KATZSCHNER, L. (1988) The urban climate as a parameter for urban development. Energy and Buildings, 11, pp. 137-147.
- KUTTLER, W. (2001) Urban Climate and Global Change. In: Lozan, J.L.; Graßl, H. & Hupfer P. (eds.) Climate of the 21st Century: Changes and Risks. Wiss. Auswertungen, Hamburg, pp. 344-349.
- LE VAN TRUNG and NGUYEN THANH MINH (2006) Mapping Land Surface Temperature (LST) from Satellite Imageries. Case Study in Ho Chi Minh City. E-Proceedings of the International Symposium on Geoinformatics for Spatial Infrastructure Development in Earth and Allied Sciences 2006.
- MESSNER, F. and MEYER, V. (2006) Flood damage, vulnerability and risk perception challenges for flood damage research. In: Schanze, J.; Zeman, E. & Marsalek, J. (Eds.) Flood Risk Management - Hazards, Vulnerability and Mitigation Measures, Heidelberg: Springer, pp. 149-167.
- NGUYEN HUU NHAN (2006) The Environment in Ho Chi Minh City Harbours. In: Wolanski, E.: The Environment in Asia Pacific Harbours, Amsterdam: Springer Netherlands, pp. 261-291.
- PATZ, J.A., CAMBELL-LENDRUM, D.; HOLLOWAY T. and FOLEY, J.A. (2005) Impact of regional climate on human health. Nature, 438, pp. 310-317.
- PAULEIT, S. and DUHME, F. (1998) Assessing the metabolism of urban systems for urban planning. In: J. Breuste, J.; Feldmann, H. and Uhlmann, O. (eds.), Urban Ecology, Berlin: Springer, pp.in Urban Ecology (Eds, Breuste, J., Feldmann, H. and Uhlmann, O.), Springer, Berlin, pp. 65-69.
- SEA START RC (Southeast Asia START Regional Center) (2006) Southeast Asia Regional Vulnerability to Changing Water Resource and Extreme Hydrological Events due to Climate Change Technical Report No. 15, September 2006, Bangkok.
- STORCH, H. and SCHMIDT, M. (2008) Spatial Planning: Indicators to Assess the Efficiency of Land Consumption and Land-use. In: Schmidt, M.; Glasson, J.; Emmelin, L. and Helbron, H. (Eds.): Standards and Thresholds for Impact Assessment. Environmental Protection in the European Union, Volume 3. 215-226. Heidelberg: Springer.
- STORCH, H. and ECKERT, R. (2007) GIS-based Urban Sustainability Assessment. In: Kappas, M.; Kleinn, C. and Sloboda, B. (Eds.): Global Change Issues in Developing and Emerging Countries, Proc. 2nd Göttingen GIS & Remote Sensing Days, 4th-6th October 2006, Göttingen, Germany. Göttingen: Universitätsverlag, pp. 17-28.
- STORCH, H. and SCHMIDT, M. (2006) Indicator-based Urban Typologies. Sustainability Assessment of Housing Development Strategies in Megacities. In: Tochtermann, K. and Scharl, A. (Eds.): Managing Environmental Knowledge. Proceedings

53

of the 20th International Conference on Informatics for Environmental Protection, EnviroInfo 2006 Graz, Aachen: Shaker, pp. 145-152.

TRAN THI VAN (2004) Investigating Feature of Urban Surface Temperature with Distribution Of Land Cover Types in Hochiminh City using Thermal Infrared Remote Sensing. E-Proceedings ACRS 2004 (Asian Association on Remote Sensing).

WICKOP, E. (1998) Environmental quality targets for urban structural units in Leipzig with a view to sustainable urban development. In: J. Breuste, J.; Feldmann, H. and Uhlmann, O. (eds.), Urban Ecology, Berlin: Springer, pp. 49-54.





